

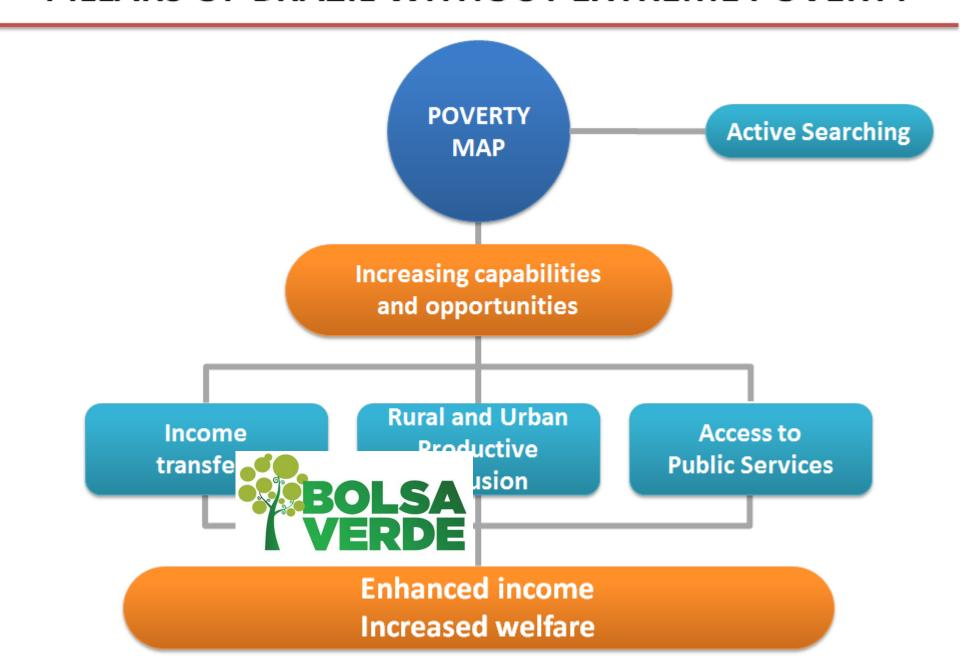
Taking inclusiveness as the starting point for green growth: Brazil's Bolsa Verde Programme

Márcia Muchagata- Advisor, Minister's Office

Ministry of
Social Development and
Fight against Hunger

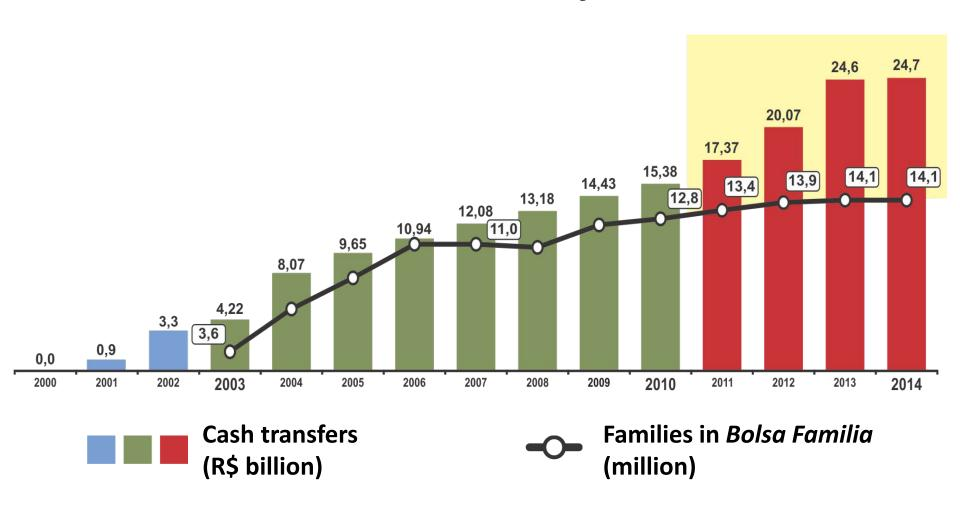


PILLARS OF BRAZIL WITHOUT EXTREME POVERTY



BOLSA FAMILIA EXPANSION

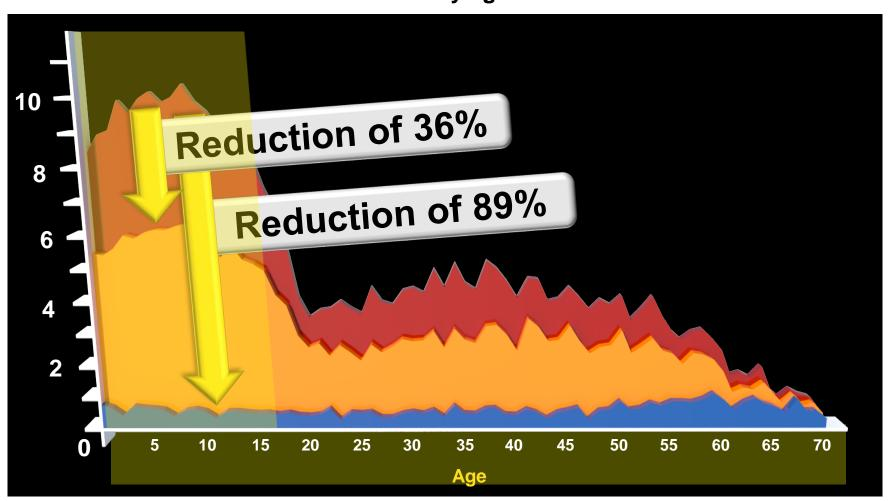
Brazil without Extreme Poverty Plan



Extreme poverty reduction (%)



Rate by age



- Without Bolsa Família
- With Bolsa Família before "Brazil Without Extreme Poverty Plan"
- With Bolsa Família after "Brazil Without Extreme Poverty Plan"

Active search - Every extremely poor family must be part of *Bolsa Familia and other social policies*

- 1,3 million families have been located and included
- 300 thousand yet to be found (estimate)





- Eradicating poverty is a strategic component of sustainable development
- Cash Transfer with conditionality on environment conservation :

Families commit themselves to maintain the forest cover and engage in sustainable production activities

 Bolsa Verde transfers to families US\$ 120 every 3 months, during a period of 2 years, renewable



Steps

3.
Partners
collect
family
data

4. Family data cross-checked with Social Unified Registry

5. Family enters the Bolsa Verde Registry and signs a Term of Agreement

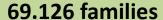
6. Min. of
Environment
sends a
payment list
to Caixa
(Public Bank)

2. Environmental **SURVEY**

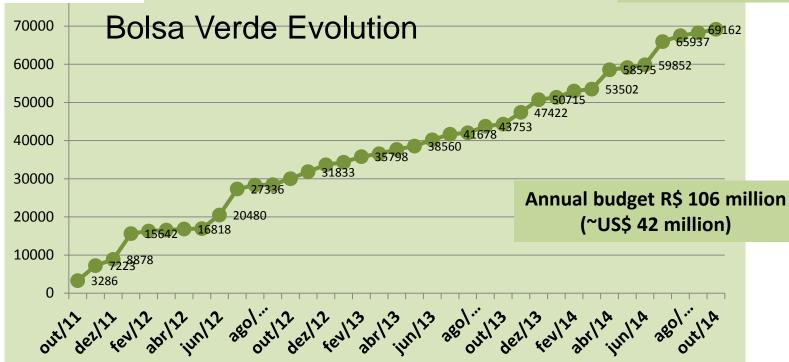
1.Partners indicate Areas

7 .Family uses Bolsa Familia card to withdraw money

8. Areas are monitored by satellite





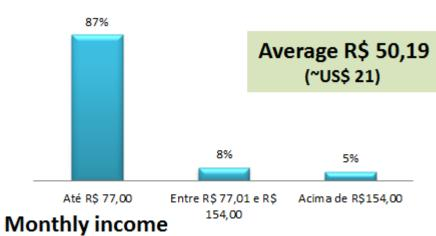


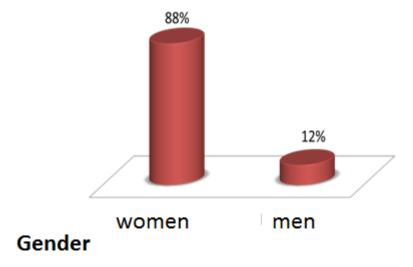
Other services offered to families:

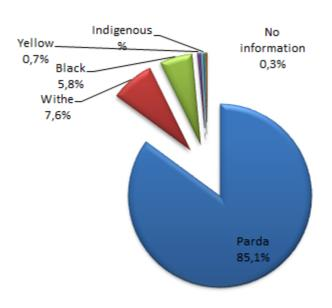
- Rural extension with design and costs adapted to forest families 26 thousand families included
- Pronatec technical courses
- Training for rural extension services
- Minimum prices policy for 16 forest products

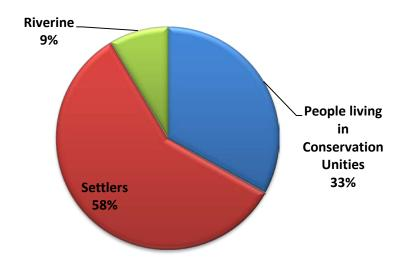


Profile of beneficiaries









Type o location

Spatial distribution Guiana 961 areas Venezuela 473.925 km² Fortaleza Monitoring reveals that 98,6 % of the areas are maintaining the forest LEGENDA cover Bolsa Verde - áreas b Unidades de C Assentamentos do INCRA Capitais Estados Campo Grande América do Sul 5,5% of the national territory monitored Oceano Biomas by Paragual Amazônia Cerrado **Bolsa Verde surveys** Mata Atlântica Caatinga Pampa Pantanal FONTES: - Base Cartográfica - IBGE, 2007; - Assentamentos - INCRA, 2012; - Biomas - IBGE/MMA, 2006; - Programa Bolsa Verde, MMA, 2012. EDIÇÃO CARTOGRÁFICA: Wagneide Rodrigues - Geögrafa

Keys to succeed

Leadership and government priority

"My government's highest determination will be to eradicate extreme poverty and create opportunities for all"

Simple design

- Family registration is simplified and organized by local authorities/partners; income is self-declared
- Cash transfers made through debit card
- Priority given to women, the preferred account holders

Large scale and easy replication

We needed programmes that could easily be reproduced across a country as large and diverse as Brazil

Clear targets and goals

The importance of a national extreme poverty line

Monitoring and evaluation

DETER- satellite monitoring